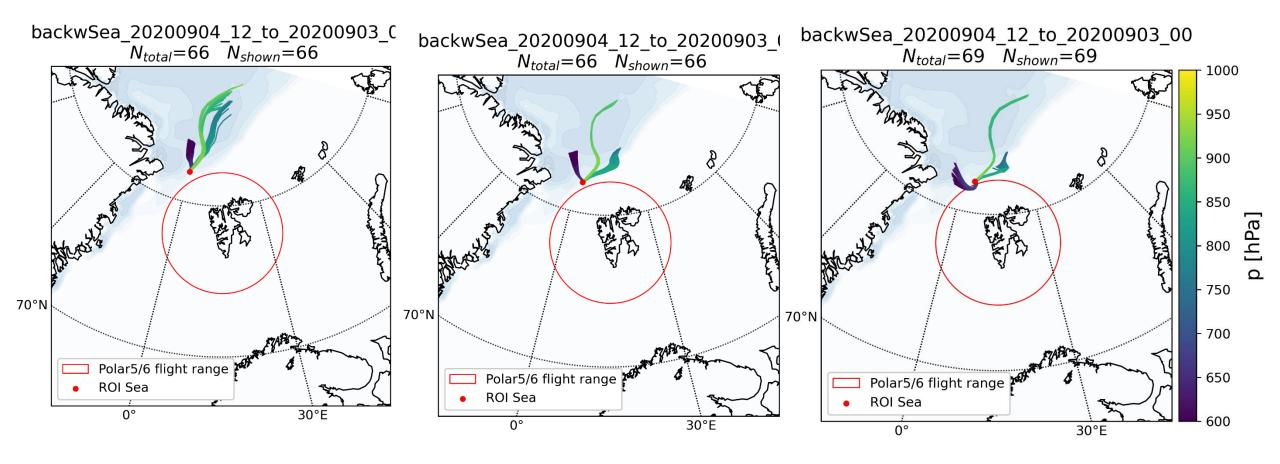
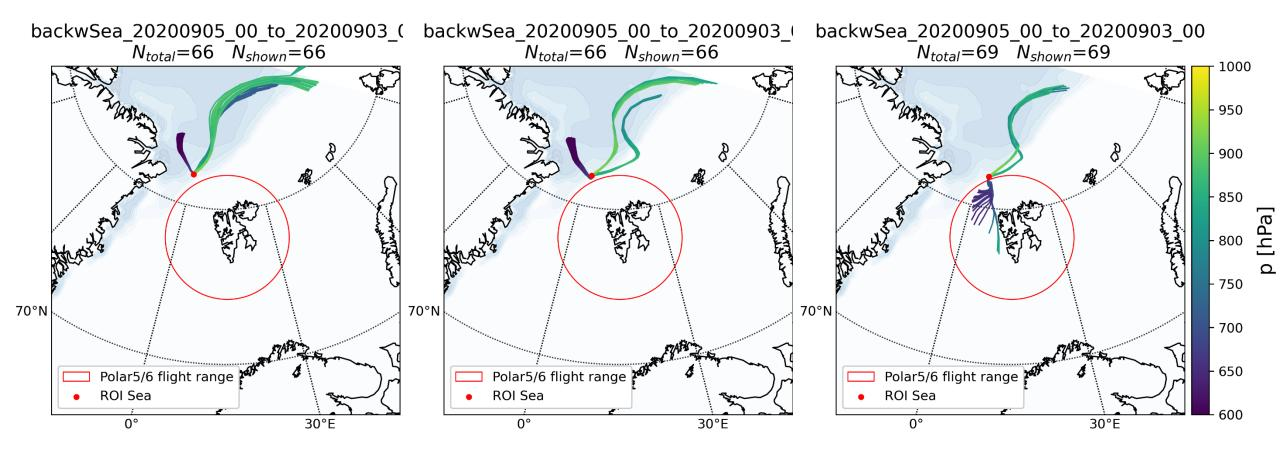


Backward Trajectories Fri 12 UTC



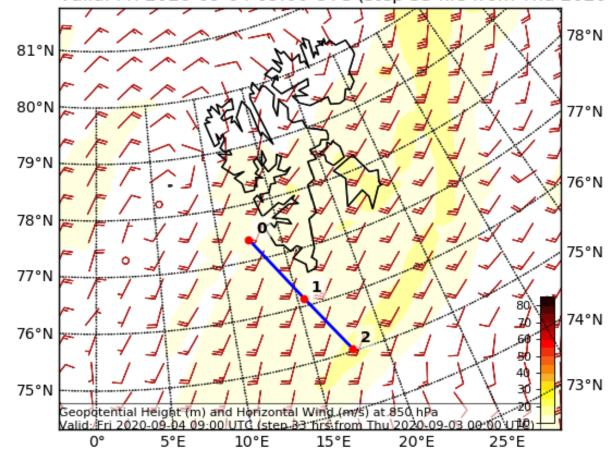
Backward Trajectories Sat 00 UTC



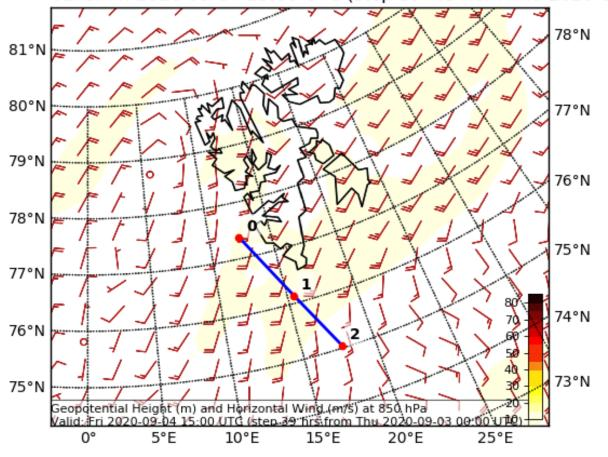
Fri 15 UTC

Fri 09 UTC

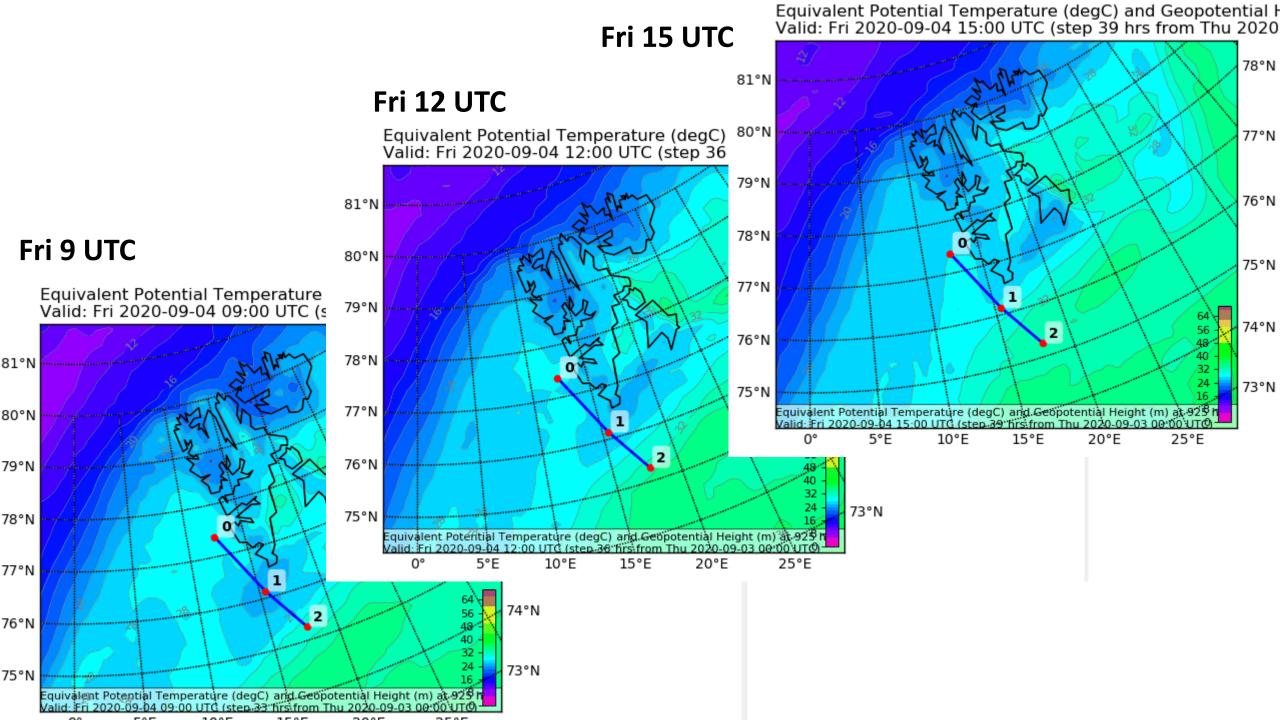
Geopotential Height (m) and Horizontal Wind (m/s) (Wind Sp Valid: Fri 2020-09-04 09:00 UTC (step 33 hrs from Thu 2020-



Geopotential Height (m) and Horizontal Wind (m/s) (Wind Spec Valid: Fri 2020-09-04 15:00 UTC (step 39 hrs from Thu 2020-09-04 15:00 UTC (step 39 hrs from



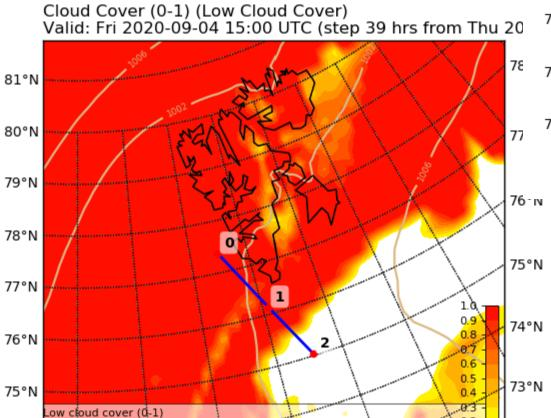
850 hPa Wind



Fri 15 UTC

ICON

ECMWF



15°E

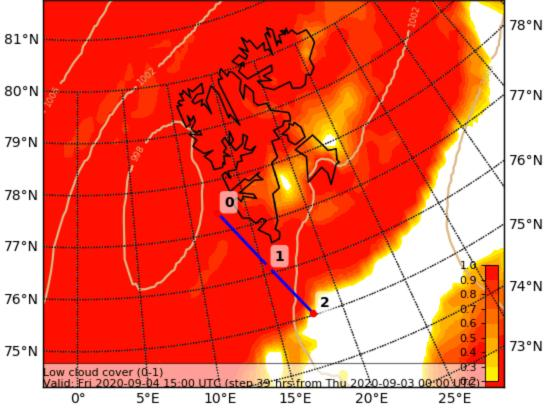
20°E

25°E

10°E

5°E

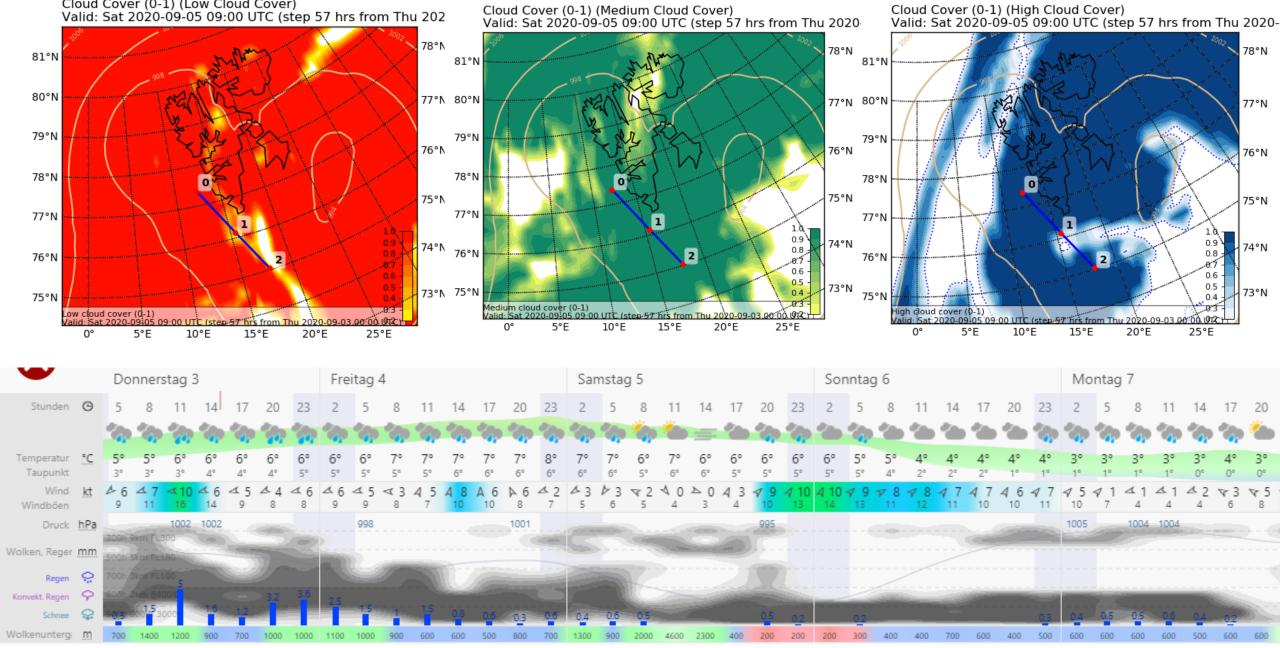
Cloud Cover (0-1) (Low Cloud Cover) Valid: Fri 2020-09-04 15:00 UTC (step 39 hrs from Thu 2020-09-03 00:00 UTC)



Saturday 09 UTC

Cloud Cover (0-1) (High Cloud Cover) Valid: Sat 2020-09-05 09:00 UTC (step 57 hrs from Thu 2020-

Cloud Cover (0-1) (Low Cloud Cover) Valid: Sat 2020-09-05 09:00 UTC (step 57 hrs from Thu 202



Saturday 15 UTC

Cloud Cover (0-1) (Medium Cloud Cover) Valid: Sat 2020-09-05 15:00 UTC (step 63 hrs from Thu 202

78°N

Cloud Cover (0-1) (High Cloud Cover) Valid: Sat 2020-09-05 15:00 UTC (step 63 hrs from Thu 2020

Cloud Cover (0-1) (Low Cloud Cover) Valid: Sat 2020-09-05 15:00 UTC (step 63 hrs from Thu

81°N

