Weather briefing ACLOUD

From Thu 22 June 2017 for Fri 23 June 2017 and next three days

Summary

High pressure system SW of Spitsbergen

SW winds over Longyearbyen and along west coast of lower part of the Spitsbergen in between 5-7.5 m/s

WINDS TOMORROW:

- over Longyearbyen will be northerly to north-easterly of 5.5m/s
- along the western coast more NW of 5.5 m/s to N of 10 m/s above Prins Karls Forland

CLOUD COVER over:

- Longyearbyen and Prins Karls Forland mostly clear sky during the day.
- NW part of Spitsbergen LLC will be present during whole day with high and mid level clouds coming from north between 09-12 UTC

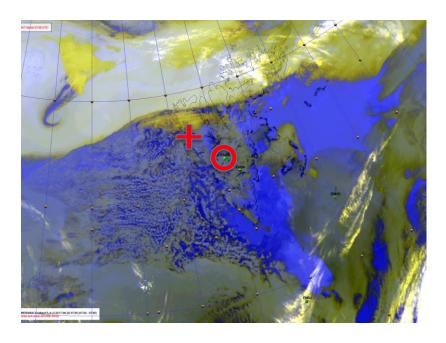
Observations Thu 22 June 2017

Satellite image

Jun 22 07:33 UTC

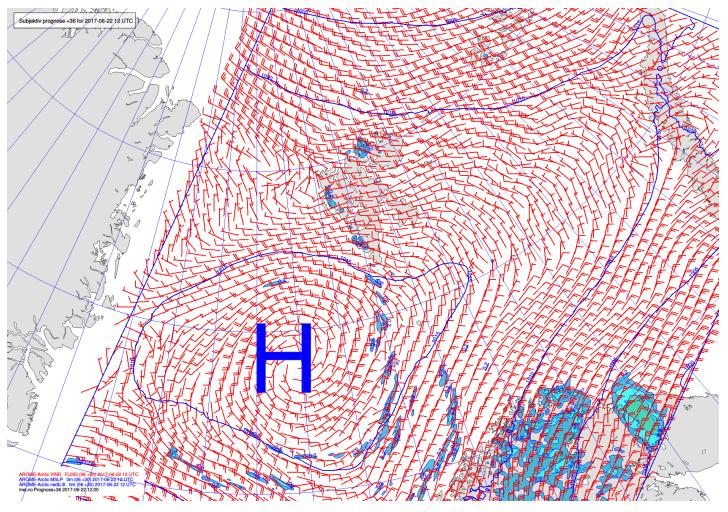
Ny-ÅlesundLongyearbyen



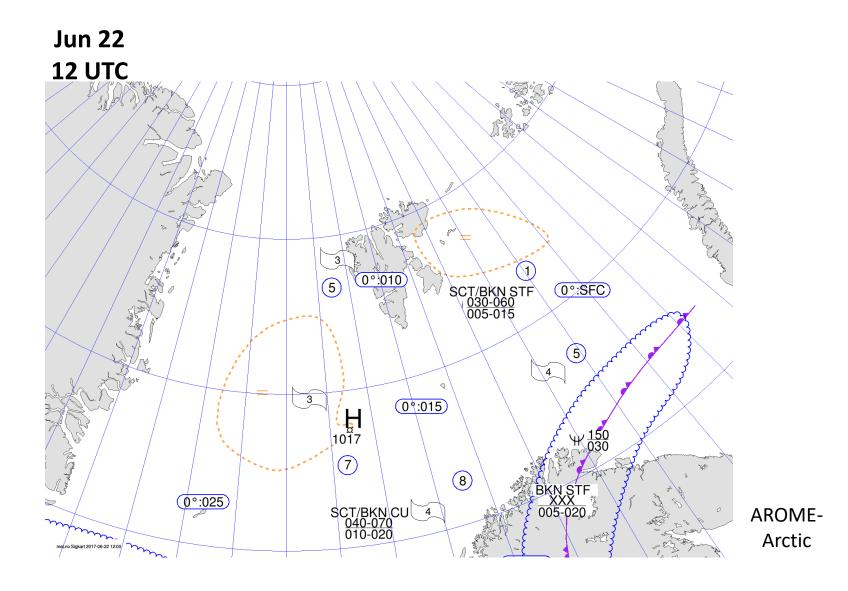


MSLP/ v_{FL050} / Fronts / Precipitation

Jun 22 12 UTC



Significant weather chart



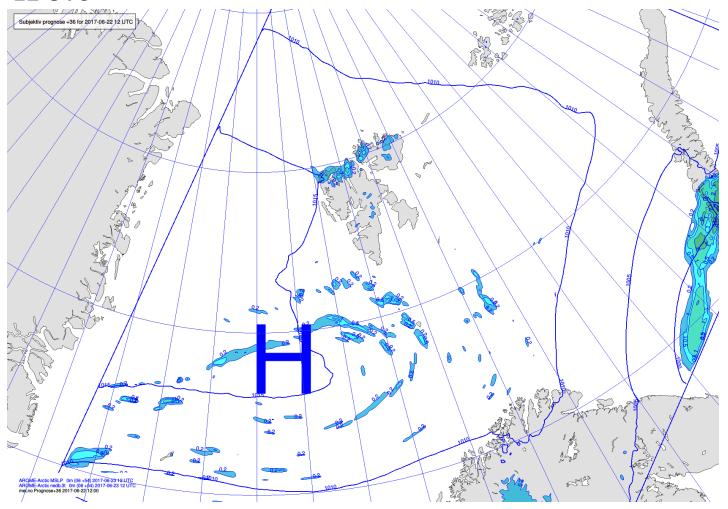
METAR and TAF

- Longyearbyen/Longyear (ENSB):
 - METAR 221020Z 23008KT 190V290 9999 SCT020
 BKN025 04/M01 Q1012 NOSIG RMK WIND 1400FT 22012KT
 - TAF 220500Z 2206/2306 25010KT 9999 SCT012 TEMPO 2206/2306 25020KT BKN012
 - No SIGMET/AIRMET
- Ny-Ålesund/Hamnerabben (ENAS):
 - METAR 220850Z 32006KT 9999 FEW011 SCT015 BKN028 03/M00 Q1013

Forecast Fri 23 June 2017

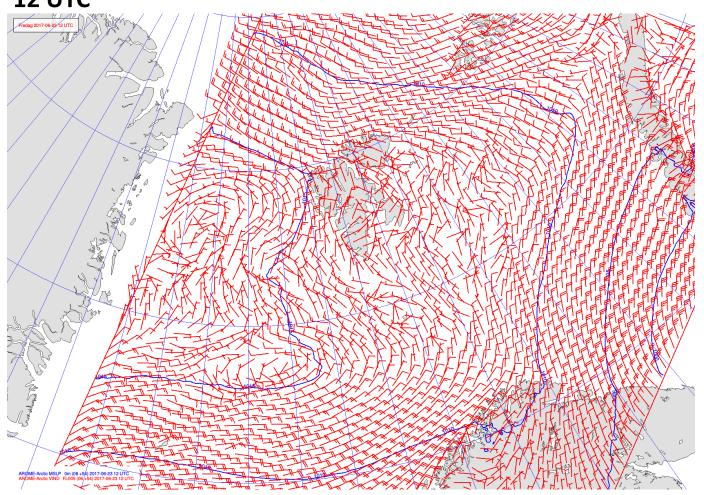
MSLP/ Fronts / Precipitation

Jun 23 12 UTC



MSLP / v_{FL005}

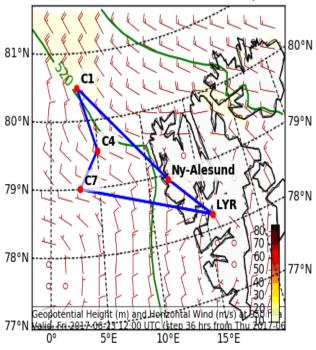
Jun 23 12 UTC





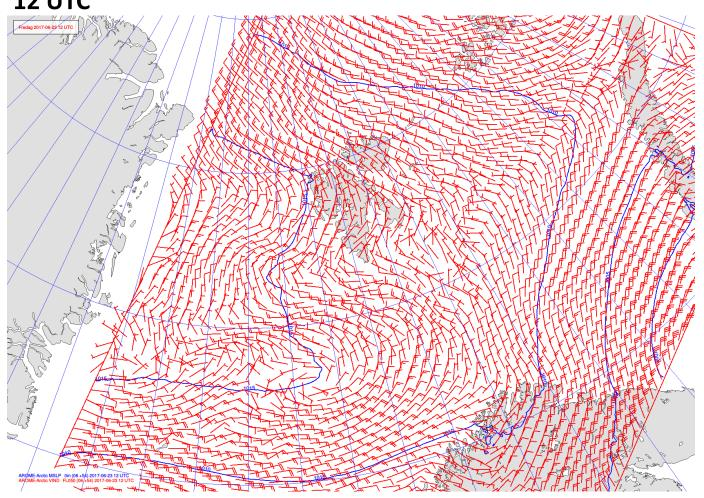
Fri Jun 23 12 UTC

Geopotential Height (m) and Horizontal Wind (m/s) (Wind Speed 10-85 m/s) at 95 Valid: Fri 2017-06-23 12:00 UTC (step 36 hrs from Thu 2017-06-22 00:00 UTC)



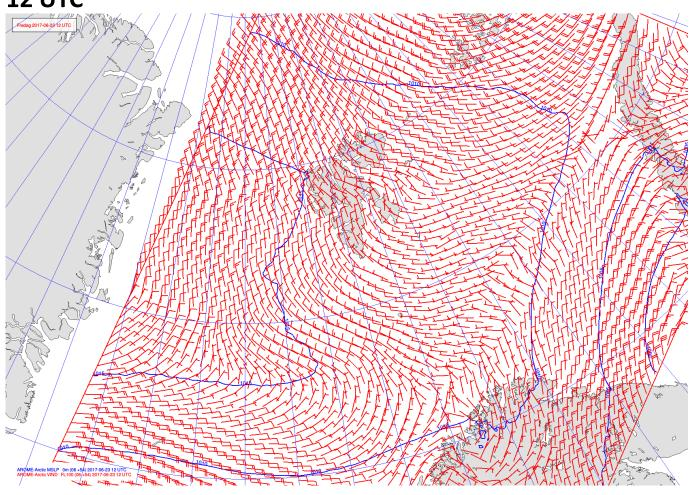
MSLP / v_{FL050}

Jun 23 12 UTC



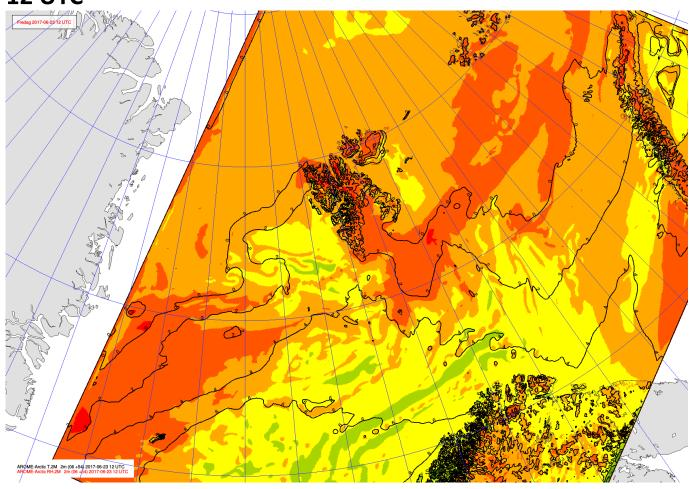
MSLP / v_{FL100}

Jun 23 12 UTC



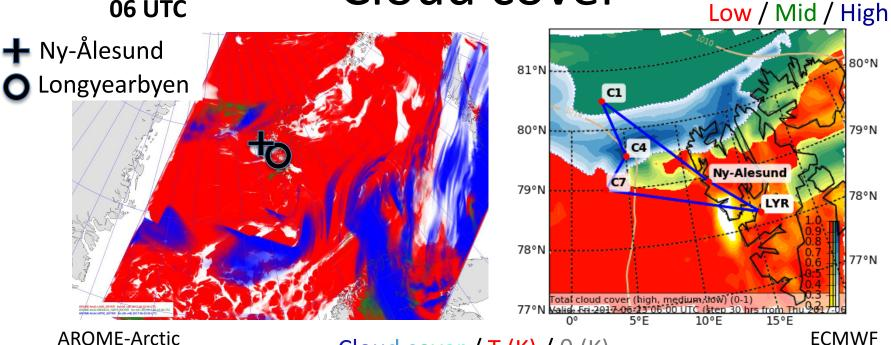
T_{2m}/RH_{2m}

Jun 23 12 UTC



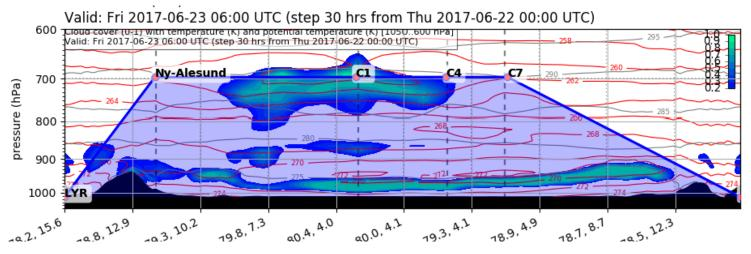
Tue Jun 23 **06 UTC**

Cloud cover



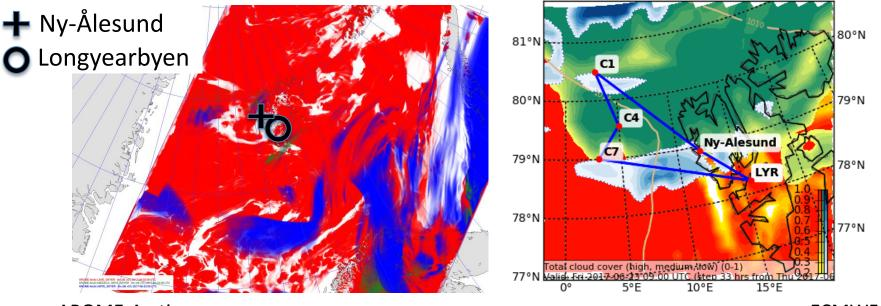
Cloud cover / T (K) / θ (K)





Tue Jun 23 09 UTC

Cloud cover

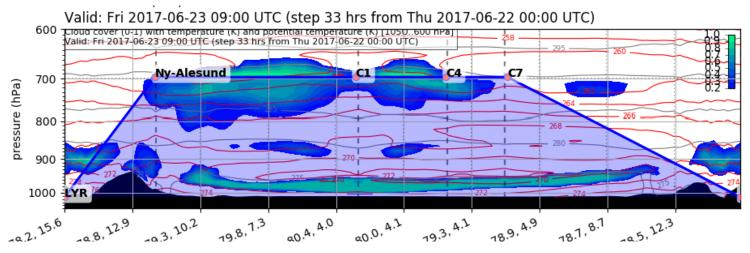


AROME-Arctic

Cloud cover / T (K) / θ (K)



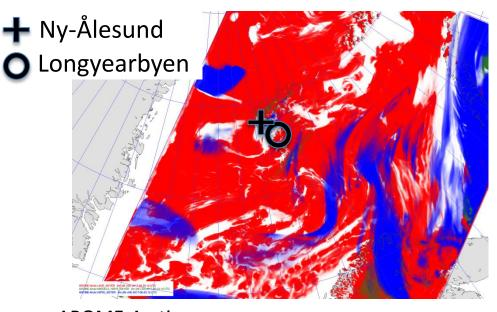
Low / Mid / High

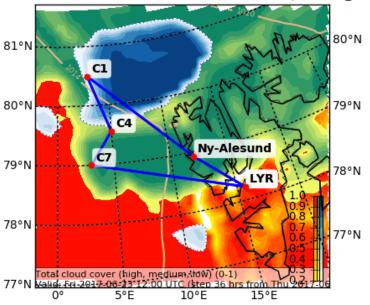


Tue Jun 23 12 UTC

Cloud cover



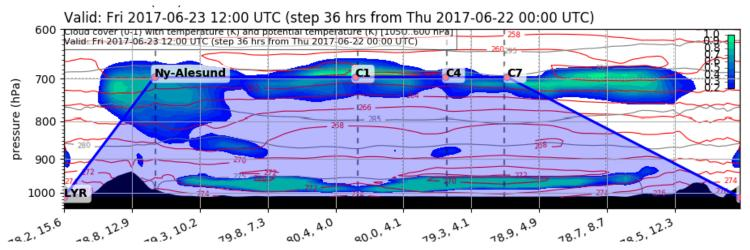




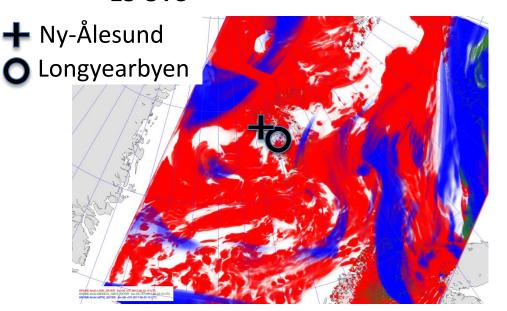
AROME-Arctic

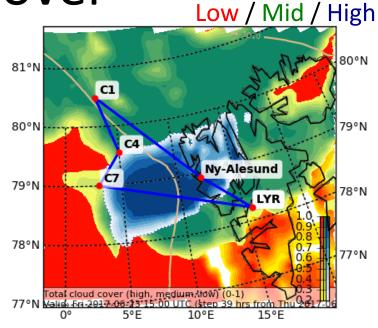
Cloud cover / T (K) / θ (K)

ECMWF



Tue Jun 23 15 UTC Cloud cover

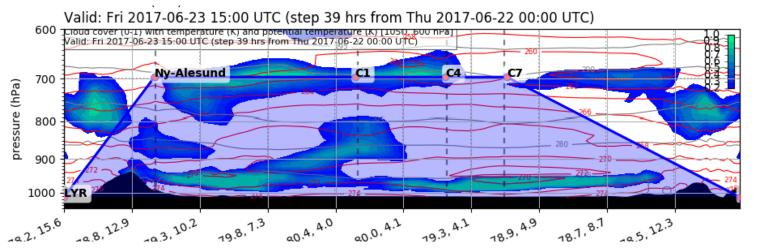




AROME-Arctic

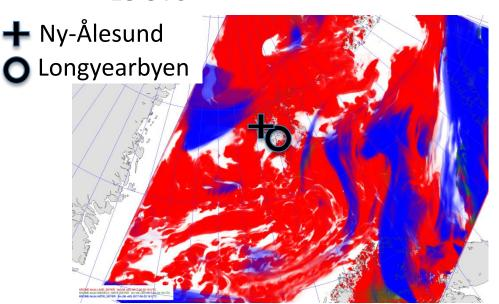
Cloud cover / T (K) / θ (K)

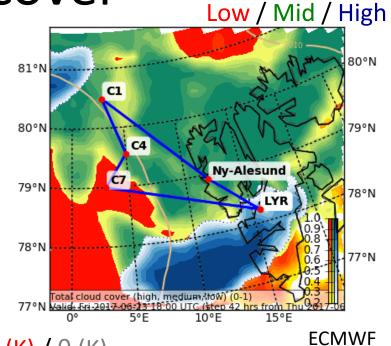




Tue Jun 23 **18 UTC**


Cloud cover

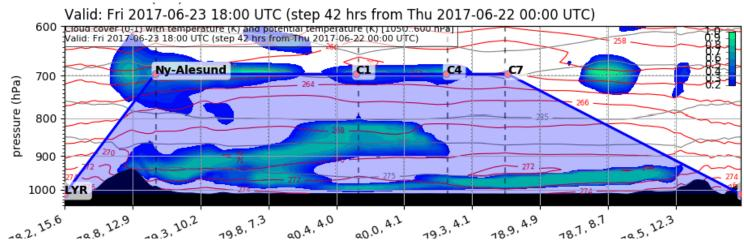




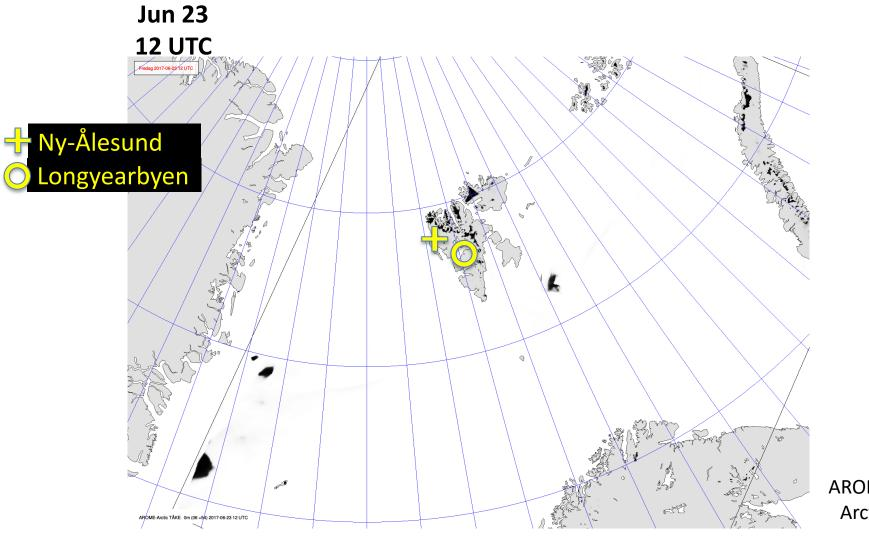
AROME-Arctic

Cloud cover / T (K) / θ (K)





Fog

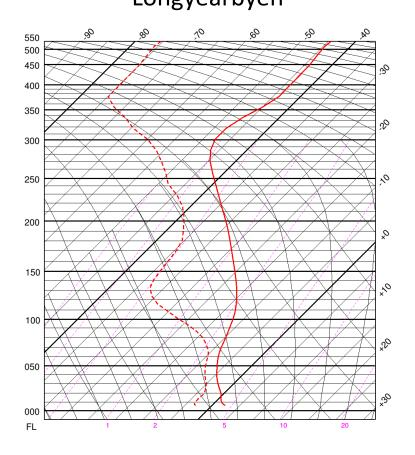


Vertical profile

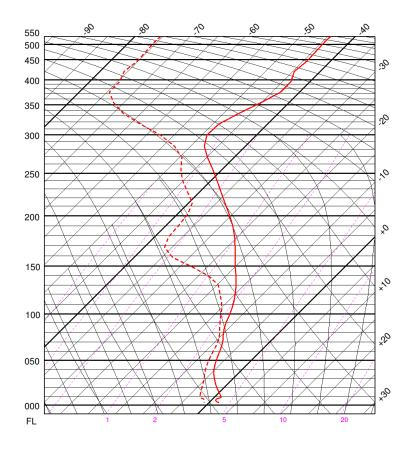
Jun 23 12 UTC

AROME-Arctic





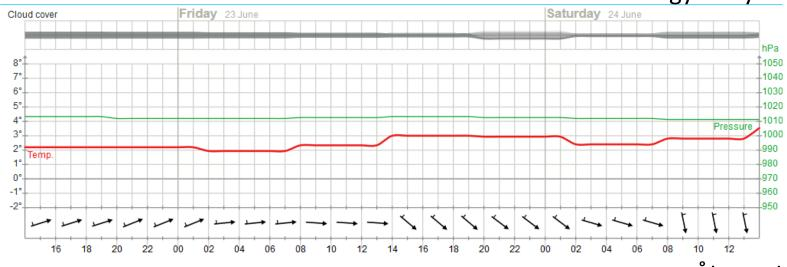
Ny-Ålesund

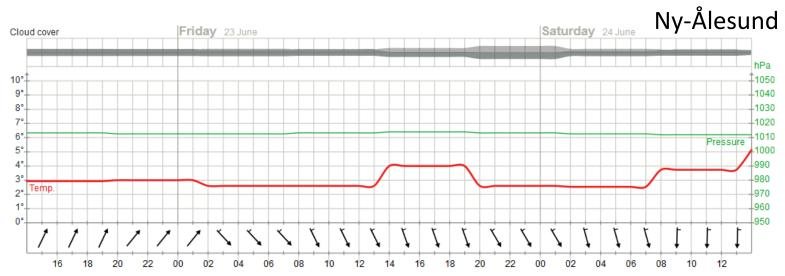


Outlook Sat 24 – Sun 25 June 2017

Meteogram

Jun 22-24 Longyearbyen

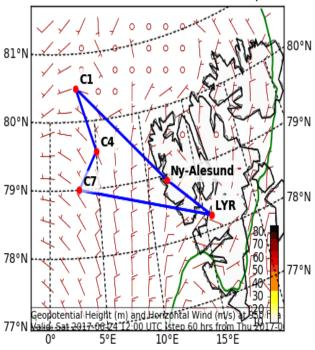






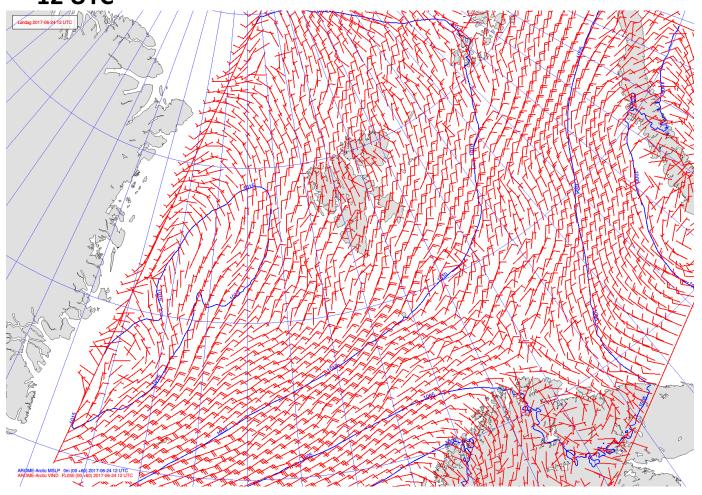
Sat Jun 24 12 UTC

Geopotential Height (m) and Horizontal Wind (m/s) (Wind Speed 10-85 m/s) at 95 Valid: Sat 2017-06-24 12:00 UTC (step 60 hrs from Thu 2017-06-22 00:00 UTC)

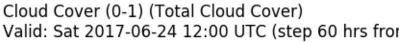


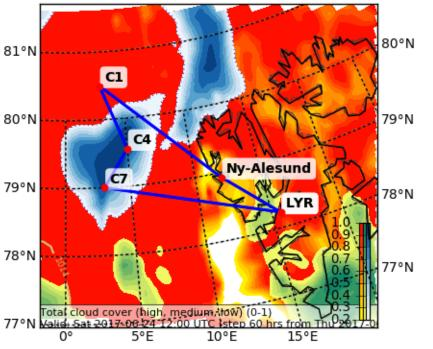
MSLP / v_{FL050}

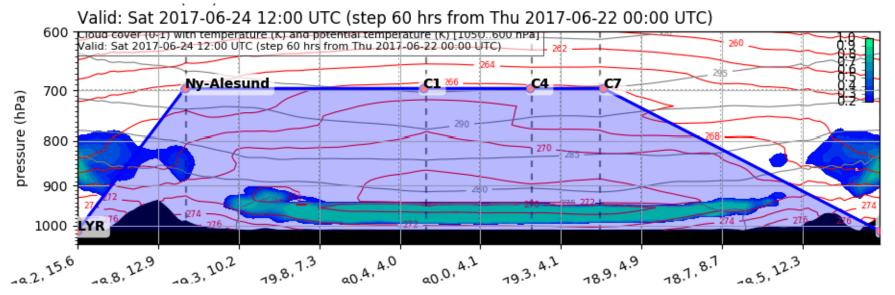
Sat Jun 24 12 UTC



Sat Jun 24 12 UTC

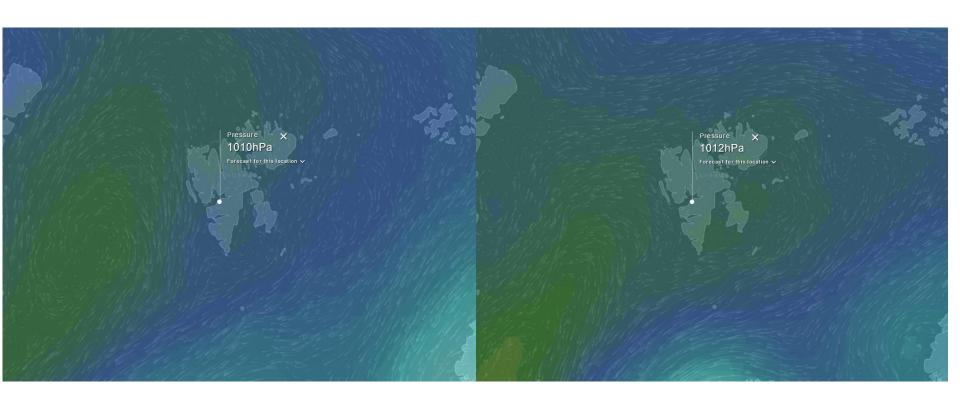








Sat Jun 24 12 UTC Sun Jun 25 12 UTC





Sun Jun 25 12 UTC

Geopotential Height (m) and Horizontal Wind (m/s) (Wind Speed 10-85 m/s) at 95 Valid: Sun 2017-06-25 12:00 UTC (step 84 hrs from Thu 2017-06-22 00:00 UTC)

